PREDICTING THE GLOBAL COASTAL OCEAN

STRATEGY AND IMPLEMENTATION PLAN

A PROPOSAL TO THE UNITED NATIONS DECADE OF THE OCEAN



TABLE OF CONTENTS

FOREWORD	3
SCIENCE AND TECHNOLOGY STRATEGY	4
Background	5
THE PROGRAMME IN A NUTSHELL	6
DRIVING SOCIETAL NEEDS	
DRIVING SCIENCE IDEAS	10
IMPLEMENTATION STRATEGY	12
IMPLEMENTATION CONCEPT	13
THE STEERING STRUCTURE	
INITIAL THEMES FOR PROJECTS	17
PHASING THE IMPLEMENTATION	
LINKED INITIATIVES	
SIGNATURES FROM COASTSPREDICT WEB PAGE	
References	23

FOREWORD

The document describes the Science and Implementation Strategy for a Programme called "Predicting the Global Coastal Ocean" dedicated to partially fulfill the United Nations Decade of Ocean Science for Sustainable Development objectives of a predicted, healthy and safe ocean. The Programme acronym is CoastPredict.

In January 2020 the first Science Strategy was presented at the UN Ocean Decade Workshop in Venice. Between February and June 2020, a consultation was open at the following web page: https://www.coastspredict.org/. Almost 200 scientists, practitioners and managers from academia, government and the private sector from 36 countries have endorsed the initiative with signatures and comments.

Using inputs from the collected signatures and discussion by the initial steering committee of the Programme, this revised document was prepared adding a draft Implementation Strategy.

The initial steering Group

Nadia Pinardi -UNIBO (IT)	Burkard Baschek -HZG (DE)
Holger Brix -HZG (DE)	Kim Cobb -GaTech (USA)
Giovanni Coppini -CMCC (IT)	Pierre De Mey -LEGOS (FR)
Emanuele Di Lorenzo -GaTech (USA)	Villy Kourafalou -Univ. of Miami (USA)
Rosalia Santoleri - CNR-ISMAR (IT)	Joaquin Tintore -SOCIB&IMEDEA (ES)

SCIENCE AND TECHNOLOGY STRATEGY



HTTPS://WWW.COASTSPREDICT.ORG/

BACKGROUND

The basic concept of a Global Coastal Ocean was defined about a decade ago in five Volumes of The Sea (Vols. 10 to 14, Harvard University Press). The revised definition is:

• the coastal ocean - that area, extending **inshore** from the estuarine mouths to river catchments affected by saltwaters and **offshore** from the surf zone to the continental shelf and slope where waters of continental origins meet open ocean currents.

In other words, the coastal ocean is the interface area where land, hydrology, ocean and atmosphere interact in a multiplicity of space and time scales and give rise to the highest ocean productivity and the strongest interaction between fresh waters, including glacier waters, and salt waters.

We now believe that, after thirty years of development in ocean predictions and operational oceanography, we are capable of understanding and predicting this complex zone where most of the human population live and the impacts of climate change will be amplified.

Most sustainable development goals (SDGs) consider the socioeconomic and environmental problems connected within this crucial area. All these goals require increased knowledge and advanced predictions of the global coastal ocean in order to provide solutions for the management and sustainable exploitation of the resources. The Programme "Predicting the Global Coastal Ocean", shortly CoastPredict, has been designed to substantially improve our capacity to address the SDG targets.

CoastPredict contributes to the UN Ocean Decade objective of "A predicted ocean" by improving our understanding of the coastal area processes using a multi-disciplinary and integrated approach and focusing on the many common worldwide features of the coastal ocean that we need to understand for knowledge based and sustainable management. The major science challenge is to advance the understanding of the role played by the coastal ocean in the global ocean dynamics, from short time scale events to climate.

Observing systems and numerical models will be developed to drive a transformative change on how to predict the coastal ocean at global

scales, bringing together diverse scientific, technological and socioeconomic communities to co-design the system at the global level.

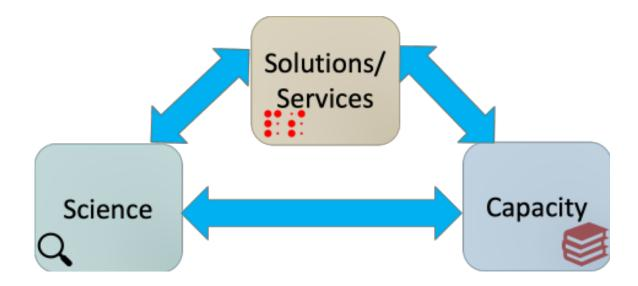
Last but not least, the Oceanobs19 Conference statement (http://www.oceanobs19.net/wp-content/uploads/2019/09/0019-Conference-Statement online.pdf) considered two high priority efforts for the next decade:

- 1) Advance the frontiers of ocean observing capabilities from the coast to the deep ocean, ... at the boundaries between ... land, ... freshwater, and human populated areas;
- 2) Improve the uptake of ocean data in models for understanding and forecasting of the Earth system.

The UN Decade of the Oceans initiative is a unique opportunity to advance the science of the global coastal ocean and the innovative solutions to its challenging problems.

THE PROGRAMME IN A NUTSHELL

CoastPredict will coordinate scientific advancements and technological innovations following three pillars:



CoastPredict outcomes and outputs will be:

- 1. Integrated and comprehensive knowledge of the global coastal ocean from short time scale events to climate, including impacts of societal drivers;
- 2. Integration of coastal and open ocean observing and modelling systems;
- 3. Improved, multidisciplinary and extended range predictive capabilities for the coastal zone;
- 4. Innovative and sustainable applications for coastal solutions/services.

DRIVING SOCIETAL NEEDS

The 17 SDGs are the primary drivers for CoastPredict.

In summary:

- → Coastal urbanization exacerbates the need for advanced monitoring and predictions of coastal inundation, of coastal pollution, of coastal habitat health and multi-hazards;
- → Climate change and related extremes are affecting population resilience at the coasts, thus coastal impact studies need to focus on extended range predictions, considering new monitoring systems, sea level rise and other coastal climate trends;
- → Sub-seasonal to seasonal (S2S) predictions in the coastal zones need to be improved through a deeper understanding of the multi-scale interactions and processes occurring at the coasts and along the shelf/open ocean region;

- → Coastal ocean health issues require an innovative combination of observing and numerical prediction systems in order to evaluate solutions and protection measures;
- → Assessments of policy target effectiveness in the coastal areas, and the connected catchments require the development of innovative Earth System numerical modelling with appropriate coupling between the meteorological, hydrological and oceanographic factors along the coasts.
- → Capacity Development supporting diverse capabilities and cultures

The contribution that CoastPredict could offer to the 17 SDG targets is discussed in the Table below.

SDG	Contributions by CoastPredict
1 Sun Bellet	Sustainable blue economy using a science-based approach that considers coastal predictions for management of resources and environmental protection.
2 200	Fishery and mariculture rely on the accuracy of the "predicted" ocean
3 ************************************	Coastal oceans are essential components of human's well-being and coastal ocean predictions help to preserve this natural resource.
4 MALTY DOLLATOR	Coastal ocean literacy is a pre-requisite for responsible citizenship at public, private and corporate levels.
5 steet (Single)	Coastal ocean solutions will consider diversity issues at all levels of the CoastPredict development.
6 MANAGEM	Predict salinization of drinkable waters, understand and predict salt intrusions in rivers, develop integrated water management plans in the coastal areas.
7 artement into	Improve the use of renewable energy from the coastal zone winds, currents (including slope currents), waves and the ecosystem resources using the predicted ocean products
8 school south	Promote safe working conditions for the coastal ocean communities using ocean prediction products



Innovative coastal tourism, mariculture, transport, gas/oil extraction, safe transport and advanced port management using **coastal prediction products**



Promote the **inclusive participation of the coastal communities** in the design and implementation of solutions, irrespective of age, sex, disability, race, ethnicity, origin, religion or economic or other status



Reliable and extended coastal inundation predictions, hazard mapping of coastal pollution from different sources eliminating dumping in the coastal zone



Connect the "predicted coastal ocean" to scientific and technological capacity to move toward more sustainable seafood production and consumption in the global coastal ocean.



Promote downscaling of climate change scenarios in the coastal zone, designing new coupled ocean-atmosphere-land-hydrology at the local scales and define impacts of different scenarios, including coastal sea level changes and extreme events at the coasts



Protect and restore coastal habitats, develop nature-based solutions for coastal erosion using coastal prediction products. Develop early warning systems for multi-hazards on the coasts.



Improve the understanding of aquifer water flows and the management of the adverse effects of coastal area saltwater intrusions.



Analyze and implement plans for coastal transboundary water problems, enhancing the collaboration of countries in setting the observing and modelling system that will enable water resources and their part of the global coastal ocean to be peacefully managed.



Mobilize resources for the co-design between scientists and coastal stakeholders on the science, solutions/services and capacity in the global coastal ocean

DRIVING SCIENCE IDEAS

The role of the coasts in the large-scale ocean circulation has been recognized since the beginning of modern oceanography and meteorology. Coasts are the waveguide for tidal waves and Kelvin waves, and play a key role in the dissipation of ocean energy. They are sources of energy for baroclinic Rossby waves crossing the ocean basins and accumulating energy in western boundary currents. Coasts shape specific upwelling/downwelling processes and are regions of freshwater influence from rivers and glaciers. Coasts interact strongly with slope currents, and they are the sites where marine biology, biogeochemistry and physics connect to produce the largest atmospheric CO2 sinks.

Despite these key issues, the "generic" understanding of the global coastal ocean is still lagging behind other topics in oceanography, probably because of the fragmented scientific approach related to the varying coastal specificities. However, Robinson and Brink (2010) attempted to define the concept of the "global coastal ocean", highlighting that a common scientific approach to studying the different coastal areas is possible. **This is the key idea for this Programme.**

In order to achieve the goal of understanding the different but similar "global coastal ocean" areas several scientific questions need to be investigated, including:

- The scientific definition of the "global coastal ocean", its physical and biochemical role in the large scale ocean circulation and ecosystem dynamics;
- The understanding of factors that affect the accuracy and limits on the predictability of the coupled atmo-hydro-land-ocean system at the coasts and the development of Limited Area Coastal Earth System Modelling;
- The sediment-light-nutrient-physics nexus in the coastal zone, its
 connection to the nutrient limitation paradigm in the open ocean and
 its effects on the predictability of coastal marine food webs and coastal
 carbon cycle;
- The optimal design of a multi-scale multidisciplinary global observing system which considers both the open ocean and the coastal observations;

- The development of new technologies and methodologies capable to resolve spatial and temporal scales of coastal processes for monitoring the essential ocean variables.
- The development of a coastal observation data management system to be synchronized and harmonized with the developments of the Ocean Data Information System (ODIS) being developed during the Decade;
- The methods for trusted data/information and interoperability across the value chain;
- The establishment of limited area modelling (nesting, downscaling) for increased process inclusion and resolution at the land-ocean interface and offshore, including probabilistic and ensemble coastal forecasting;
- The optimization of data assimilation methods in the coastal ocean for ocean predictions, multi-scale capability of data assimilation algorithms, usage in unstructured grid models;
- The investigation and predictions of the salinization of inland coastal waters, both surface and underground, together with coastal erosion and geomorphological changes;
- The development of coastal urban meteorology and oceanography concepts and tools;
- Sustainable Mariculture and Capture Fisheries;
- The economic, ecological and societal carrying capacity of the coastal ocean

Some of these science challenges will be matched to specific solutions and services to be developed by Projects as proposed in the Implementation Strategy offered in the next section.

IMPLEMENTATION STRATEGY



HTTPS://WWW.COASTSPREDICT.ORG/

IMPLEMENTATION CONCEPT

Solutions/services for the global coastal areas rarely involve the setting of a monitoring and prediction system to assess impacts from events to climate trends. For example, solutions for storm surge predictions considered mainly depth-integrated modelling thus preventing the direct consideration of the climate change sea level trend due to warming/freshening of the oceans. In addition, solutions/services have not been adequately intercompared between coastal areas. For example, prediction and monitoring systems for the loss of coastal coral reefs across the world oceans has been different for no specific reasons.

The CoastPredict initiative has, among others, the challenge to define coastal areas of the global ocean where similar solutions can be implemented, tested and evolved or, on the contrary, where different solutions are required. The first attempt to classify the different coastal areas of the world ocean was done by Robinson and Brink (2010) and here is shown in Fig.1.

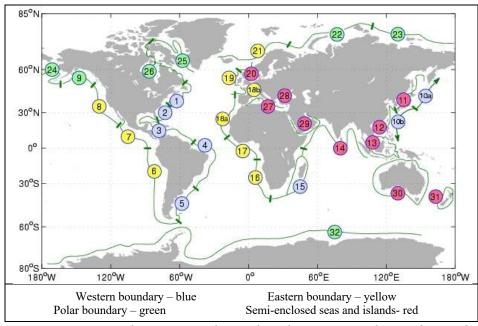


Fig. 1 From Robinson and Brink, The Sea, Vol. 14 (2010)

This coarse grain classification already gives an idea that four predictive systems, solving issues of societal importance, using advanced science understanding and solutions, could be required. The requirements could be different in terms of both observing and modelling systems as well as for the predictability. This is the basic idea which will guide the implementation of CoastPredict: starting from societal needs develop

solutions in similar and/or contrasting ocean areas and understand what the different requirements are, demonstrate the solution effectiveness and build capacity in the local communities.

One of the key concepts to be used in building the programme implementation is the "Ocean Value Chain" process (see Fig. 2). CoastPredict will enhance the "basic information infrastructure" because it will develop integrated open-to-coastal-ocean prediction services that will be based on openly available large scale prediction information. The coastal predictions will set the fitness-for-use of the global scale open ocean information and will address the gaps in observing and forecasting Programme for the coastal areas. The will also services/solutions by extensively using the information products of the coastal prediction systems to arrive to fit-for-purpose information for the end-user communities.

The "basic" and "tailored" information data products will undergo different levels of quality assessment during the duration of CoastPredict to arrive at the end to establish standards for quality assurance in the different parts of the Ocean Value Chain.

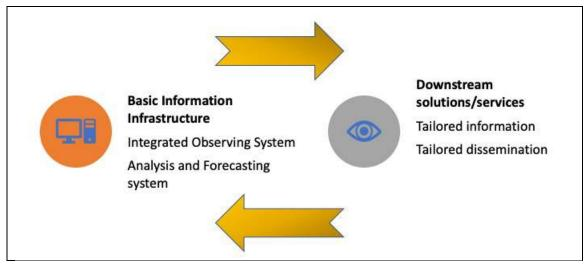


Fig. 2 Schematic of the "Ocean Value Chain" process

THE STEERING STRUCTURE

For such a large initiative, we need a solid coordination and management structure that will monitor and ensure the activities are carried out on time.

For the UN Ocean Decade there is not a specific structure recommended so we devised one that should have the capability to overview the work for the entire 2021-2030 period.

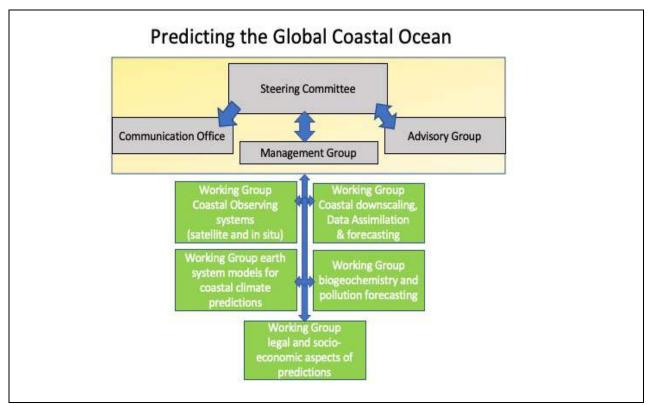


Fig. 2 The management structure of Coastspredict

Here we describe the role of each structural group in Fig. 2:

A. Steering committee: it is composed by scientists and managers from academia, government and the private sector that also belong to the working groups. It is keeping the overall view of the program and the coordination of the projects. It is chaired by a Chair and co-Chair who are nominated by the Steering Committee at its first meeting and they will be in charge for 3 years with the possibility of a 2 years re-nomination. The Committee will be responsible for

- drafting the updates of the general science and implementation strategy in consultation with the Advisory Group. It will include representatives of other linked UN Decade Projects.
- B. Advisory Group: it is composed of representatives of IOC and WMO structural elements, the Unesco International Hydrology Program, the United Nation Environment Program (UNEP) and international programmes such as GEO, Geo-BluePlanet, OceanPredict, WCRP. Its aim is to advice on the strategic implementation and have an external guidance on the Program. Some participants to the Advisory group could also be part of the Management Group.
- C. Management Group: it has the mission to follow the everyday activities of the Programme, connect with sponsors and the parent organizations, IOC and WMO. It is chaired by the Chair and the Cochair of the Steering Committee. It will be composed of representatives of the Steering Committee, in particular the coordinators of the Projects, and representatives of the Advisory Group (as many as necessary). The composition will be evaluated every three years and changes will be approved by the Steering Committee and the Advisory Group.
- D. **Communication Office:** it will work under the guidance of the Steering Committee to develop activities with strategic communication components. It will advise all teams on best practices as it relates to strategic communications.
- E. Working groups: these groups have the mission to discuss methodologies, best practices, technical issues and steering of the projects. The working groups should be composed of the coordinators of the projects and other project partners that could help the maintain efficient cross-disciplinary and cross-project activities.

INITIAL THEMES FOR PROJECTS

Several "Decade Projects" should be created on the basis of scientific and implementation challenges in the contrasting coastal areas.

At this moment, five crucial themes are envisaged:

- 1) The physical-sedimentary-biological-chemical coastal ocean dynamics and their predictability. This project tries to solve the nexus of the role of the coastal ocean in the large scale ecosystem dynamics.
- 2) **Multi-hazard coastal prediction systems**. This project develops the integrated observing and modelling system for forecasting capable to sustain innovative early warning systems and hazard mapping from extreme events to S2S time scales.
- 3) Climate change predictions in the coastal zone. This project develops the earth system coastal modelling for the long term predictions in the coastal areas, developing the validation/calibration and assimilation methods in order to keep track of uncertainties and arrive at the local coastal scales.
- 4) Predictions and scenarios for coastal protection (incl. Nature Based Solutions). This project develops the observational data collection requirements and the methodologies of multi-scale, multi-model predictions for assessing engineering and natural solutions for the protection of the coastal zone from adverse effects of land based pressures and climate change trends.
- 5) Forecasting and applications for sustainable coastal economic activities. This project connects prediction products to socio-economic activities toward sustainable development. Mariculture, local fisheries, tourism, ports, shelf renewable energy production socio-economic data should be coupled with multihazard early warning systems for safety and to climate change predictions to maintain sustainable levels of exploitation of resources.

Projects should be built on the basis of these themes and proposed by the S&T Committee and Advisory Group at their first meeting.

Projects should be formulated following some basic principles, i.e.:

- Have a clear stakeholder engagement plan
- Have at least three ocean areas of implementation and study (relocatable solutions are essential), one of which in a developing country.
- Include data management and best practices for open access data
- Provide end-to-end demonstrations
- Multi-national, multi-disciplinary and diversity balanced groups
- Make an effort to use new methodologies and technologies within the different aspects of the project;
- Include a plan for after-the-project continued development of the basic information infrastructure upgrades and solutions/services with adequate public/private partnerships;
- Include capacity building and ocean literacy activities.

PHASING THE IMPLEMENTATION

CoastPredict will normally have 5 phases. They approximately will consist of:

- 1) a First Phase (1,5 years, 2020-2021) where the Strategic science and implementation Plan will be completed, the steering and advisory committees formed and the first round Projects (FR Projects) designed. Links with potential financial partners will be scrutinized in this phase.
- 2) a Second Phase (3 years, 2022-2024) where the FR Projects will be carried out in different world ocean coastal areas;
- 3) a Third phase (2 years, 2025-2026) where the FR Project outcomes will be reviewed by scientists and stakeholders driving the design of the follow-up Projects for the next three years;
- 4) a Fourth phase (3 years, 2027-2029) where second round (SR) Projects, including revised FR and new Projects, will be carried out;
- 5) a Fifth phase (2030) planning the further exploitation of the CoastPredict outcomes.

The duration of the FR and SR Projects will be decided on the basis of the scope and funding required. Every Phase will include extensive dissemination and communication activity.

LINKED INITIATIVES

The initial steering Group has entertained several conversations with other International and UN Decade initiatives and received positive feedback for the coordination among the projects.

The outstanding parent program of CoastPredict is OceanPredict (http://oceanpredict19.org/) which in the past twenty years has organized the large scale world ocean predictions standards and developed a group of Coastal Ocean and Shelf Sea Task Team that started the international coordination for coastal predictions. The OceanPredict Governing Board was supportive of CoastPredict and key scientists from OceanPredict will be sitting in the CoastPredict Steering Committee.

The Global Ecosystem for Ocean Solutions (GEOS) UN Decade proposed Programme, is coordinated with CoastPredict: Emanuele Di Lorenzo is part of the initial Steering Committee for CoastPredict and Nadia Pinardi will sit in the GEOS Steering committee to ensure maximum coordination.

The programme "Developing Ocean Observing Capacity During the UN Decade for Ocean Sciences for Sustainable Development: A Community Prospectus" has publicly supported CoastPredict on the web page comments and its leaders have signed the CoastPredict web page. The key actors of this program will be inserted in the CoastPredict Steering Committee.

Last but not least, informal presentations at IOC (Expert Team of Operational Ocean Forecasting Services meeting, December 2019) and at WMO have paved the way to coordinate CoastPredict with the relevant structures of the two organizations.

SIGNATURES FROM COASTSPREDICT WEB PAGE

	As of June28, 2020		
	NAME SUDNAME	AFELLATION	NATIONALITY
- 1	NAME-SURNAME Matias Gabriel Dinapoli	AFFILIATION	NATIONALITY ARGENTINA
	Giuliana Berden	CIMA (UMI IFAECI/CNRS-CONICET-UBA) Buenos Aires University	ARGENTINA
	Claudia Gloria Simionato	Centro de Investigaciones del Mar y la Atmósfera (CIMA/CONICET-UBA)	ARGENTINA
	Diego Moreira	Centro de Investigaciones del Mar y la Atmosfera (CIMA/CONICET-UBA)	ARGENTINA
	Laura Ruiz-Etcheverry	CIMA CONICET-UBA	ARGENTINA
	Walter Dragani	Servicio de Hidrografía Naval/ Universidad de Buenos Aires	ARGENTINA
2	Emlyn Jones	CSIRO	AUSTRALIA
	Colette Kerry	UNSW	AUSTRALIA
	Moninya Roughan	UNSW, Sydney	AUSTRALIA
2	Vicente Fernandez	EuroGOOS AISBL	BELGIUM
_	Vicence i cinandez	EUROGOGO AISBE	DEEGIOW
	Pauline Simpson	International Oceanographic Data and Information Exchange (IODE) of the IO	OC BELGILIM
	Marilaure Gregoire	Liege University	BELGIUM
	Arthur Capet	MAST-FOCUS, Uliege	BELGIUM
	Sébastien Legrand	Royal Belgian Institute of Natural Sciences	BELGIUM
	Luc Vandenbulcke	Univ. Liege	BELGIUM
	Aida Alvera-Azcárate	University of Liege	BELGIUM
	Alexander Barth	University of Liege	BELGIUM
4	Mauro Cirano	Federal University of Rio de Janeiro (UFRJ)	BRAZIL
	Youyu Lu	Bedford Institute of Oceanography, Fisheries and Oceans Canada	CANADA
	Shiliang Shan	Royal Military College of Canada	CANADA
	Fraser Davidson	Fisheries and Oceans Canada & OceanPredict	CANADA
6	X. San Liang	Nanjing Institute of Meteorology	CHINA
Ů	Guimei LIU	National Marine Environmental Forecasting Center	CHINA
	Yangyang Zhao	State Key Laboratory of Marine Environmental Science (Xiamen University)	CHINA
	Tangyang Zhao	State Key Laboratory of Tropical Oceanography, South China Sea Institute of	CHINA
	Shuqun Cai	Oceanology	CHINA
	Can Chen	College of the Environment and Ecology, Xiamen University	CHINA
	Hao WEI	Tianjin University	CHINA
			CUBA
	Amilcar E. Calzada Estrada	Meteorology Institute of Cuba	CYPRUS
	George Zodiatis	ORION Joint Research and Develpment Center Danish Meterological Institute	
	Jun She		DENMARK
	Magdy Abdelwahed	The General Authority For Fish Resources Development	EGYPT SANDS
11	Hjálmar Hátún	Faroe Marine Research Institute	FAROE ISLANDS FAROE ISLANDS
12	Karin Margretha Húsgarð Larsen Jukka Seppälä	Havstovan (Faroe Marine Research Institute)	FINLAND
12	Lauri Laakso	Finnish Environment Institute, Helsinki	FINLAND
	Timo Tamminen	Finnish Meteorological Institute Marine Research Centre, Finnish Environment Institute	FINLAND
12			
13	Pierre-Yves Le Traon	Mercator Ocean International CNRS	FRANCE
	Christophe Delacourt		FRANCE
	Claire Dufau	Collecte Localisation Satellites (CLS)	FRANCE
	Pierre De Mey-Frémaux	DR CNRS, Ponts'80, LEGOS	FRANCE
	Ivane PAIRAUD	Ifremer	FRANCE
	Nadia Ayoub	LEGOS/CNRS, Toulouse	FRANCE
	Guillaume Charria	LOPS/Ifremer	FRANCE
	Fabrice Hernandez Jan Petzold	IRD University of Hamburg	FRANCE
		University of Hamburg Alfred Wegener Institute	GERMANY GERMANY
	Pier Luigi Buttigieg		
	Lars Nerger Estelle Obligis	Alfred-Wegener-Institute EUMETSAT	GERMANY GERMANY
	François Montagner	EUMETSAT	GERMANY
	Stephan Dick	Federal Maritime and Hydrographic Agency (BSH)	GERMANY
	Burkard Baschek	Helmholtz-Zentrum Geesthacht	GERMANY
	Holger Brix	Helmholtz-Zentrum Geesthacht	GERMANY
	Sina Bold	Helmholtz-Zentrum Geesthacht, Institute of Coastal Research	GERMANY
	Joanna Staneva	HZG	GERMANY
15	Yannis N. Krestenitis	Aristotle University of Thessaloniki	GREECE
	Yannis Androulidakis	Aristotle University of Thessaloniki	GREECE
	George Alexandrakis	Coastal & Marine Research Lab Institute of Applied and Computational Mathematics Foundation for Research and Technology-Hellas	GREECE
	Georgios Sylaios	Democritus University of Thrace	GREECE
	George Petihakis	Hellenic Cenrte for Marine Research (HCMR)	GREECE
	Katerina Spanoudaki	IACM-FORTH	GREECE
	Vassilios Vervatis	National and Kapodistrian University of Athens	GREECE
	Nikolaos A. Kampanis	Research Director, Head Coastal & Marine Research Lab, FORTH	GREECE
	remoid 55 M. Nampanis		SILLEGE
	Konstantinos Topouzelis	University of the Aegean Department of Marine Sciences	GREECE
	Konstantinos Topouzelis George Kallos	University of the Aegean, Department of Marine Sciences WeMET P.C.	GREECE GREECE

7 Jacob Siferman Serak Hinst Serak Hinst Serak Hinst Serak Hinst Serak Hinst Agenute nationale per le nazwe bichologie, l'energie e la relicipa economico Marca Zavatarelli Aleta Mater Studionari, Università di Rologna, Physics and Astronomy Dept., 8	RELAND
Agentate Sandret Agentia nazionale per la ruptw bechologia, Fanangia e lo reliuppo economico Marca Zovetarelli Alexa Mater Stadionari. Università di Bolograi, Physics and Astronomy Dept., 2	BRAIL
Marca Zovetareli Alexa Mater Studionan, Università di Rologna, Physics and Astronomy Dept., 3	IDNAID.
Andrea Valentini Arpan Entito-Bonagna	ITALY
Andrea Starto Cartre for Maritime Research and Experimentation	ITALY
Artusio Nasarru DNCC	ITALY
Ali Apringilia DMCC	ITALY
Glargia Verrit CMCE	ITALY
Results Sertation ENE-ISMAN	ITALY
Martifella Eerta CNE-ISMAN	ITALY
Roberts Sciencia CNR-ISMAN	ITALY
Marceto Magaidi ENR-ISMAN	ITALY
Notifie Prients Department of Physics and Actionomy, University of Bologna	ITALY
Artorio Rowillino ETT	ITALY
Gissoppe Materilla ETT SpA and Historical Occurring Society — La Specia	ITALY
Giolean's Coppini Earth Mediterranean Centre on Climate Charge Foundation	ITALY
Farshid Daryetor East-Mediterranean Centre on Climate Charges Foundation	ITALY
Staffares A. Ciliberts East-Mediterranean Centre on Climate Charges Foundation	ITALY
Simona Missina Euro-Mediterranean Centre on Climate Charge Foundation	ITALY
	ITALY
The state of the s	
Annatus Sriffs SMAX, OVII	ITALY
Georg Unglesser SAAN-OW, Vensula	ITALY
Simona Simonosili Intituto Autonalis di Geoffice e Vultarialigia	ITALY
Laura Graella (stituto: Maximmale di Conorregnatia e di Geoficia)	ITALY
Contras Soldore (st Mactemale di Conaragnatia e di Gentinia)	ITALY
Grangero Conserve National Institute of Consengraphy and Applied Geophysics	ITALY
Anna Terusat DGS	ITALY
Stefanio Querro DGS - Intituto Nazionale di Dissuraggiafia e di Gestisina	ITALY
Stefanio Salver DGS - britico Nazionale di Oceanagrafia e di Geofficia Sperimentale	ITALY
Pacifo Lazarii OGS - Intituto Nazionale di Dovernagrafia e di Destrutta Sperimentale	ITALY
Denuta Ciersi DES Intituto Nazionale di Oceanografia e ul Geofficio Sperimentale	ITALY
Clena Mauri DGS, Intrato Martenale di Donaragnatia e Gentinia Sperimentale, Trieste	ITALY
Variatia Caritin DGS, Intituto Nazionale Dissarragnafia e di Gentinia Sperimentale	ITALY
Federico Falcini CNE	ITALY
Marco Anadas Intituto Nazionale di Geoffice e Vulcaralogia, Rome	ITALY
After C WELLS Resumbles Livings by	JAPAN -
	BDEEA
Acres Institute of Ocean Science & Technology, Sares	BEREA
Go-Seong Byun Roma Hydrographic and Ocuanographic Agency, Republic of Korea	
A Add Drags	MALTA
2 Jelena Krissenie MED FOL UNEP/MAP	MONTENEGRO
Sam Mahwila SANUMARK, University of Namibia	HAMERA
4 Guidborg Salvik. Institute of Marine Research, Norway	NORWAY
Artistic Squadum Rentes Senting Center Rentes Senting Center	NORWAY
Kal Christensen Nerwogian Meteorological Institute	NORWAY
Lars R. Hole Nerwegian Meteorological Institute	NORWAY:
Cockin Mauritann Nerwegian Micromological Institute	NORWAY
Pouls Rehas Centre of Marine Sciences, University of Algorye, Portugal	POKYUGAL
Flade Wortes CRAs Marine and Environmental Research Centre, University of Algane	PORTUGAL
Francisco Jawer Carryssams MARETEC - Instituto Superior Terreto - Universidade de Lisboa	PORTUGAL
Ransio News Unifolitie	PORTUGAL
The state of the s	SAUDI ARABIA
LIDERATE DESCRIPTION OF THE PROPERTY OF THE PR	
The state of the s	SOUTH AFRICA
Seria Momo. University of South Africa	
Seria Mismo University of South Mina Yoonja Kang Chomain National University	SOUTH COREA
Seria Mismo University of South Minta Yoonja Kang Chomain National University Maritime Engineering Laboratory, Politochnical University of Catalonia	SPAIN
Seria Miserio University of South Africa Yoonja Kang Chienain National University Martitrue Engineering Laboratory, Politochelosi University of Catalonia Adm Matter AZM - Bassas Rescorch & Technology Wilanco	SPAIN SPAIN
Seria Mismo University of South Minta Yoonja Kang Chomain National University Maritime Engineering Laboratory, Politochnical University of Catalonia	SPAIN
Seria Miserio University of South Africa Yoonja Kang Chienain National University Martitrue Engineering Laboratory, Politochelosi University of Catalonia Adm Matter AZM - Bassas Rescorch & Technology Wilanco	SPAIN SPAIN
Seria Mismo University of South Africa Yoonja Kang Chemism National University Marrians Expline informs Marrians Expline informs Marrians Expline informs April - Bassaus Research and Technology Alliance Arms Rubbs Arms Chemism Arms	SPAN SPAN SPAN SPAN
Seria Mismo University of South Africa Yoonja Kang Chemian National University Worsel Expire Inference Mentional Expire Inference Mentional Expire Inference APT - Because Responds is Technology Alliance APT - Because Responds in Technology Alliance APT - Because Responds in Technology Alliance APT - Because Responds in Technology Alliance APT - Betta Expire Payer Expire Exp	SPAIN SPAIN SPAIN SPAIN SPAIN
Seria Mismo University of South Africa Voorija Kang Chemain National University Warnard Expline Information Autor Matter APT — Beasaw Respect & Technology Affaire Apter Matter APT — Beasaw Respect & Technology Affaire Apter Matter APT — Beasaw Respect & Technology Affaire Apter Matter Apter Matter APT — Beasaw Respect & Technology Affaire Apter Matter Apter Matter Apter	SPAN SPAN SPAN SPAN SPAN SPAN
Seria Mismo University of South Africa Veoria Kang Chemism National University Normal Explorative Marketing Mismal Explorative Marketing Advant Explorative Marketing Advant Maler APT - Bases Respect & Technology Affance Amis Nation APT - Bases Respect & Technology Affance Amis Nation APT - Bases Respect and Technology Affance APT - Bases Respect and Technology Affance APT - Bases Respect APT - Bases Respect and Technology Affance APT - Bases Country APT - Bases	CPAIN SPAIN SPAIN SPAIN SPAIN SPAIN SPAIN SPAIN
Seria Mismo University of South Africa Voorija Kang Chemain National University Misman Expire Information Misman Matter ACT - Busines Respect & Technology Alliance Actor Matter ACT - Busines Respect & Technology Alliance Actor Matter Actor Matter ACT - Busines Respect & Technology Alliance Actor Matter	CPAN SPAN SPAN SPAN SPAN SPAN SPAN SPAN
Seria Miserio University of South Africa Voorja Karig Wornal Capins inforces Martine Engineering Laboratory, Politechnical University of Catalonia Advin Mader Agvin - Busses Respond & Enchrology Allance Arms Rubbs MEDIA (Capins Arms Rubbs) Arms Rubbs MEDIA (Capins Rubbs) Media Genetics and Mart Calic Martin Cali	CPAIN SPAIN
Serial Mismo University of South Africa Voorja Karg Chemium National University Mismal Expire Information ARTH - Beause Research and Technology Alliance Adulfo Unianto ARTH - Beause Research and Technology Alliance ARTH - Beause Control ARTH - Beause Co	CPAIN SPAIN
Seria Mismo Veoria Karg Chemism National University Mismat Expire Informat Mismat Expire Informat Advisor Mader ACT - Because Respects in Enthodings Alliance Action Mader ACT - Because Respects in Enthodings Alliance ACT - Because Respects in Enthodings Alliance ACT - Because Respects in Enthodings Alliance ACT - Because Respects in Individual Series and Technology Alliance ACT - Because Respects in Individual Series in Individual Ser	CPAIN SPAIN
Seria Mismo Veoria Karg Chemium National University Warrant Expire infurties Martifree Engineering Laboratory, Politicianis University of Catalonia Auton Malier APT - Beasses Respect in Enghnology Alliance APT - Beasses Respect in Enghnology Alliance APT - Beasses Respect in Individual Chemistry of Catalonia APT - Beasses Respect in Individual Chemistry APT - Beasses Respect in Individual	CPAIN SPAIN
Seria Mismo Veoria Karg Chemism National University Mismat Expire Informat Mismat Expire Informat Advisor Mader ACT - Because Respects in Enthodings Alliance Action Mader ACT - Because Respects in Enthodings Alliance ACT - Because Respects in Enthodings Alliance ACT - Because Respects in Enthodings Alliance ACT - Because Respects in Individual Series and Technology Alliance ACT - Because Respects in Individual Series in Individual Ser	CPAIN SPAIN
Seria Mismo Veoria Karg Chemium National University Warrant Expire infurties Martifree Engineering Laboratory, Politicianis University of Catalonia Auton Malier APT - Beasses Respect in Enghnology Alliance APT - Beasses Respect in Enghnology Alliance APT - Beasses Respect in Individual Chemistry of Catalonia APT - Beasses Respect in Individual Chemistry APT - Beasses Respect in Individual	CPAIN SPAIN
Seria Miserio Veorga Kareg Chemier National University Martine Engineering Laboratory, Politechnical University of Catalonia Advice Mader April - Beases Respond & Reshoods & Technology Alliance Amis Rubbs April - Beases Respond & Reshoods & Technology Alliance April - Beases Beaser's and Technology Alliance April - Bease Beaser's and Technology Alliance April - Bease Beaser's sand Convening and forecasting System, SDCM Alliande Critic Annel Rossos MEDEA (CSC-URI) MADEA (CSC-URI) Mette Cell	CPAIN SPAIN
Seria Miserio Veoria Karig Denniari Rapins Privities Martini Expins Privities April - Bassaid Research and Exchanding Allabor April - Bassaid Research and Exchanding Allabor April - Bassaid Expinsi Expinsi Expinsion Expinsion Expinsion Martini Expinsi Martini Marti	CPAIN SPAIN
Seria Miserio Veorga Kang Deenan National University National Expires Informa. Martine Expires Information Martine Expires Information University of Catalonia Advise Mader APT - Beasan Respects in Enchorings Alliance APT - Beasan Respects in Enchoring and Torecosting Systems, SDCRI APT - Beasan Respects in APT - Be	CPAIN SPAIN
Seria Mismo Voorja Kang Cheeser National University Mismal Expire Inform Marker Adion Mader ADT - Beaser Respond is Enthoding Albano Anna Rabbs ART - Beaser Respond is Enthoding Albano Anna Rabbs ART - Beaser Respond is Enthoding Albano ART - Beaser Respond is Individual University of Catalonia Anna Rabbs ART - Beaser Respond is Individual Albano Artification and Cheeser and Technology Albano Anna Rabbs Artification Artification Anna Rabbs Artification Artification Anna Rabbs Artification A	CPAIN SPAIN
Service Ministrice Very States Very States Very States Very States Martine Engineering Laboratory, Politechnical University Martine Engineering Laboratory, Politechnical University of Catalonia Addin Mader ACT - Bassaus Respond & Technology Alliance Act - Bassaus Control & Catalogy Alliance Act - Bassaus Control & Control & Control & Control & Technology Alliance Anima Possous Inspaire Genology Martine Cell & Verticute of Martine Colk Martine Cell & Verticute of Martine Sciences (CON-Cold), Barcanese Sover Gantia & Verticute of Martine Sciences (CON-Cold), Barcanese Martine Garden & Verticute of Martine Sciences (CON-Cold), Barcanese Martine Garden & Verticute of Martine Sciences (CON-Cold), Barcanese Martine Garden & Verticute College & Octoonografia Martine Garden & Verticute College & Octoonografia Martine Balton Fortique Alverse Reppi Social Science (Catalo) Cole octoonografia (BD) Entition Alverse Reppi Social Baltante (Calando) Cole octoonografia (BD) Entition Macalon Social Baltante (Calando) Social Balt	CPAIN SPAIN
Seria Miserio Veorga Kang Chemien National University Martine Engineering Laboratory, Politechnical University of Catalonia Affile Research Responsibility Politechnical University of Catalonia Affile Research Responsibility Politechnical University of Catalonia Affile Research Engineering Laboratory, Politechnical University of Catalonia Affile Research and Responsibility Politechnical University of Catalonia Affile Research and Teacher Research and Teacher Segretary Affile Research Affile Research and Teacher Segretary Affile Research	CPAIN SPAIN
Service Ministrice Very States Very States Very States Very States Martine Engineering Laboratory, Politechnical University Martine Engineering Laboratory, Politechnical University of Catalonia Addin Mader ACT - Bassaus Respond & Technology Alliance Act - Bassaus Control & Catalogy Alliance Act - Bassaus Control & Control & Control & Control & Technology Alliance Anima Possous Inspaire Genology Martine Cell & Verticute of Martine Colk Martine Cell & Verticute of Martine Sciences (CON-Cold), Barcanese Sover Gantia & Verticute of Martine Sciences (CON-Cold), Barcanese Martine Garden & Verticute of Martine Sciences (CON-Cold), Barcanese Martine Garden & Verticute of Martine Sciences (CON-Cold), Barcanese Martine Garden & Verticute College & Octoonografia Martine Garden & Verticute College & Octoonografia Martine Balton Fortique Alverse Reppi Social Science (Catalo) Cole octoonografia (BD) Entition Alverse Reppi Social Baltante (Calando) Cole octoonografia (BD) Entition Macalon Social Baltante (Calando) Social Balt	CPAIN SPAIN
Serial Miserio Veorga Karig Chemian National University Marthris Engineering Laborators, Politicidated University of Catalonia Marthris Engineering Laborators, Politicidated University of Catalonia Althree Mader APT - Beause Research and Technology Alliance APT - Beause Control Control APT - Beause Control	CPAIN SPAIN
Serial Mistrio Voorija Karig Chemian National University Marsel Capins Informa. Marstine Eighnering (absorbers, Politicians University of Catalonia Alion Mader APT - Busses Respond in Enchology Aliance ARTI - Basses Respond and Tourised Control of Series System, SDCNI ARISTO Uniano ARTI - Basses Respond in Enchology Aliance ARTI - Basses Respond in Enchology Aliance ARTI - Basses Control ARTI - Basses Respond in Enchology Aliance ARTI - Basses Respond	CPAIN SPAIN SWEDEN SWEDEN
Serial Miserio Voorga Kang Chemier National University Mirrard Expires Informs Mirrard Expires Informs Author Mader APT - Beases Responds & Enthodings Alliance Aptil - Beases Control Elias Beases Control Elias Beases Control Elias Beases Control Morto Col Elias Beases Control Morto Col Elias Beases Control Morto Col Morto Col Elias Beases Control Morto Col Morto Col Morto Col Elias Beases Control Morto Col Mort	CPAIN SPAIN
Serial Miserio Voorja Karig Chemian National University Marrian Engineering Laboratory, Politechnical University of Catalonia Materian Engineering Laboratory, Politechnical University of Catalonia Advin Mader April - Bassaur Respond & Enghology Alliance Anna Rabis	COMIN SPAIN SP
Serial Miserio Voorga Kang Chemier National University Mirrard Expires Informs Mirrard Expires Informs Author Mader APT - Beases Responds & Enthodings Alliance Aptil - Beases Control Elias Beases Control Elias Beases Control Elias Beases Control Morto Col Elias Beases Control Morto Col Elias Beases Control Morto Col Morto Col Elias Beases Control Morto Col Morto Col Morto Col Elias Beases Control Morto Col Mort	CPAIN SPAIN

12	Amei Huroa-Chaffei	Star University	TUNBIA
33	Murat Guerlas	Doker Eylat University, restitute of Marino Sciences and Technology	TURKEY
-	Material Block	Interital Technical University	TURKEY
	Com Bermozu	Middle East Technical University Furthubs of Marine Sciences	TURKEY
34	Louise Derroch	British Oceanographic Data Centre, National Oceanography Centre	us.
	Veronique Creath		UK
1	Prof. J. Jeanus Allien	Chief Executive, Plymouth Marine Laboratory	UK
1	John Siddom	Head Ocean Epretaiting, Met Office	MIK.
7	Onten Wimer-Beder	Met Office	HK
	Withela De Dominisis	National Oceanography Centre	ile.
	Cara Fowell	Management of the Control of the Con	UK.
_	Ansper Hole	National Oceanography Centre	UK:
1	Lucy Bricheso	National Oceanography Centre	HE.
	terry 8 lackford		OK.
1	Or Lucy Wrichers	L. State and Company of the Company	OK.
	Evangalos Spyration	University of Stirling	U#
	Tall Eger	Center for Esastal Physical Oceanography, (200), Norfelb, VA	USA
	Stowen L. Oyestra	Dayyein Manel Sea Lab	USA
	Nissy Tiange	Earth Science and Observation Center, CRES, University of Colorado Bookler	USA
	Young Rast-Choi	Florida Yetenhattonat University	USA
	Hafael Schillar	Fargo	USA
	Drify Small	DEO Blue Florest (vitted se	USA
	Emanuele Di Lororae	Georgia Institutor of Technology	USA
	Gall Scowings	Braduate School of Occasing raphy, University of Rhode Island	USA
	Alon F. Bluerberg	Juptov kraftgerns, 251 W 507H ST NEW YORK, NY 10001-3610	IISA
	Sorgiui Hei	Lindstone State University	IISA
	Residence Huang	Louistana State University	IISA
	Gid Brante Blesdan	Louistana Uviseruttas Methe Tomortfum	USA
-	Pierre Leiminiaux	Massachusetts Institute of Technology, Massachusetts	USA
	Paul M. DiGlacomo.	MORA/NESOS.	115 A
	Christopher A. Edwards.	University of California Santa Cruz	USA
	Haghs Murtiguide	University of Maryland	USA
	Villy Kourafalou	University of Mianti	USA
	Hardook Kang	University of Miams	USA
	Peter Mirrott	University of Miams	USA
_	Tarray Cugotavan	University of Miartii	USA
	Brian Drworkowski	University of South Alabanta	USA
	Jay Peorlman	Four tindges, WA	USA
	Ostar Gartta	Water Mapping, LLC	USA
	iohi William	Rutgers University, New Jersey	USA
	Nguyen Ba Thuy	National hydrometeorological forecasting center of Vietnam	VIETRAM
	Nguyen Manti Dung		METRAM
	Down Quarry Tri		METRAM
	Phon Shanh Ngoc	Wetram National Center for Hydro-meteorological Forecasting	VIETNAM
	Nguyer Kim Guong		VIETNAM
-1	De Dinh Chivn	(MHCW, Vietnorn Institute of Meteonology, Hydrology and Climate Change	METNAM

REFERENCES

The Global Coastal Ocean, 2010. The Sea, Harvard University Press, Vol. 13-14A and B, A.R.Robinson and K.Brink editors.